RUCUS 2018

Amy Gilson, PE Director of Public Works City of Charlotte If you don't like the way I drive, get off the sidewalk.



City of Charlotte

Population 9,074

Eaton County Seat

12.17 miles of Major Streets

25.76 miles of Local Streets

6.82 miles of State Trunkline

45.91 miles of Sidewalk



Our Roadsoft Journey



City originally requested Roadsoft in 1999. Nothing got done.

Current version of Roadsoft was requested in 2004. Started building the database.

GM Job Bank employee input road information from Highway Needs sheets.

GM Job Bank employee also put in the signs. We've since updated using LDC.

Sidewalk Module was introduced as part of Version 6.7 in 2008. Sidewalk information was populated in 2008-2009.

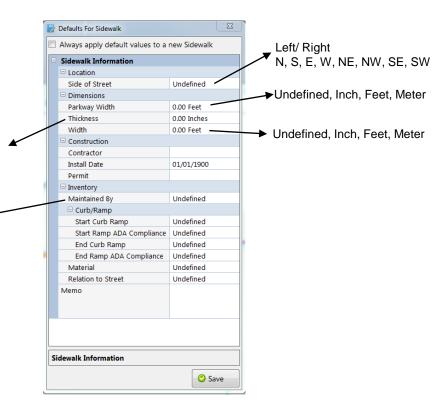
How we got started



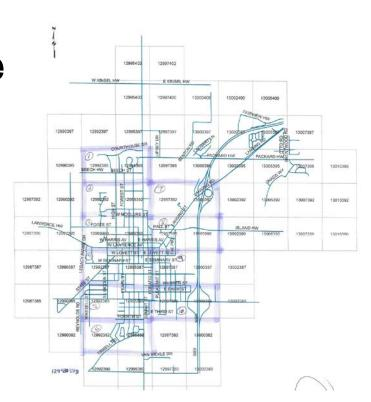


Undefined, Inch, Feet, Centimeter, Meter

City Private Road Commission Township Undefined



Manageable Chunks





Physical check of the data

Sidewalk Inventory Report

Street	From	То	Side	Side of Street	Width (ft)	Length (ft)	Sq. Ft.	Material	Condition	Start Curb Ramp	End Curb Ramp	Date Installed
W Lovett St	S Clinton St (0.305)	S Sheldon St (0.366)	Left	North	1	322	1288	Concrete		Undefined	Undefined	1/1/1900
City Major					5'					ADA	ADA	
W Lovett St	S Clinton St (0.305)	S Sheldon St (0.366)	Right	South	AP.	322	1288	Concrete		Undefined	Undefined	1/1/1900
City Major					5'					ADA	ADA	
W Lovett St	S Sheldon St (0.366)	S Bostwick St (0.431)	Left	Ungermed	x,	343	1372	Concrete		Undefined	Undefined	1/1/1900
City Major	Schelden	K		South	5'					ADA	ADA	
W Lovett St	8-Shaiden St (0.366)	8-Rosauck St (0.431)	Left	North	1.	343	1372	Concrete		Undefined	Undefined,	1/1/1900
City Major	Somick	Scalson			5'					ADA	ADA	
W Lovet St	3 31 1/4 St (0.366)	S. Boston St (0,431)	Right	South	4	343	1372	Concrete		Updafined	Undefined	471/1900
City Major	SISIAN	WASHE		V	1			/		ADA	1	
W Lovett St	9,31-100-61 (0,395)	9 Bel (4 481)	Right	Undefined	4	343	1372	Concrete		Undefined	Undefined	1/1/1900
City Major	XIAMOV	SAMOUNE						1				10
W Lovet St	S Bostwick St (0.431)	EL0*******(0.500)	Left	North	1	364	1456	Concrete		Undefined	Undefined	1/1/1900
City Major		Scochran			12'					ADA	ADA	
W Lovett St	S Bostwick St (0.431)	E Lovett St (0.500)	Right	South	y	364	1456	Concrete		Undefined	Undefined	1/1/1900
City Major		s cochran			10 9"					ADA	ADA	
W Lovett St	-E Lovet 31 (0.500)	S Washington St (0.565)	Left	North	1	343	1372	Concrete		Undefined	Undefined	1/1/1900
City Major	5 cochran			100,000	4'10"					ADA	ADA	
W Lovett St	E 105ed St (0.500)	S Washington St (0.565)	Right	South	1	343	1372	Concrete		Undefined	Undefined	1/1/1900
City Major	Scochtan			ĕ	11'-	7"				ADA	ADA	
W Lovett St	S Washington St (0.565)	S Oliver St (0.625)	Left	North	1	317	1268	Concrete		Undefined	Undefined	1/1/1900
City Major					51					SADA	ADA	
W Lovett St	S Washington St (0.565)	S Oliver St (0.625)	Right		40	317	1268	Concrete		Undefined	Undefined	1/1/1900
City Major					5'3"					ADA	ADA	
W Lovett St	S Oliver St (0.625)	Pleasant St (0.723)	Left		A	517	2068	Concrete		Undefined	Undefined	1/1/1900
City Major				4	10"					ADA	ADA	3 111300
W Lovett St	S Oliver St (0.625)	Pleasant St (0.723)	Right	South	1	517	2068	Concrete		Undefined	Undefined.	1/1/1900
City Major					5'					ADA	ADA	
E Lovett St	Pleasant St (0.723)	Prairie St (0.806)	Left		A	438	1752	Concrete		Undefined	Hadefined.	1/1/1900
City Minor				-	-1					ANA		
										HUN	Intersect	
/13/2009 7:16:32 PM loadSoft Version 6:9:3												Page 23 of 39
coadocit version 6.9.3												Inv

Sidewalk Inventory Report

Charlotte

Report Module: Sidewalk Inventory

Today's Date: Monday, July 13, 2009

Report Filter

eld Name Operator Value(s)

ROAD: City/Twp = Charlotte



Cool "New" Features



Obstructions:

Fire Hydrant Power Pole

Sign

Streetlight

Tree

Utility Cabinet

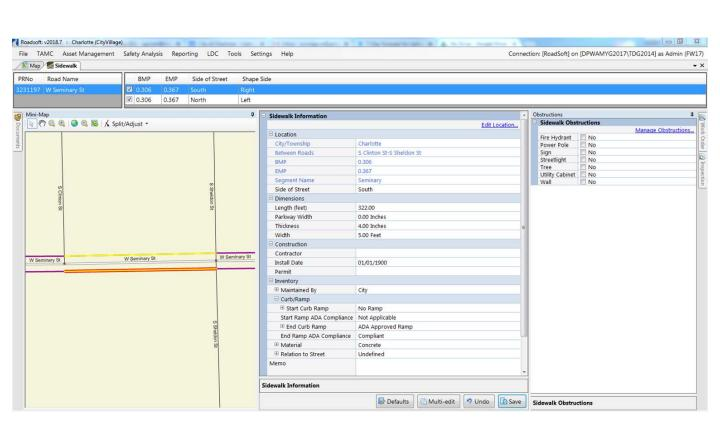
Wall

Ability to add and edit obstructions

Parkway Width

Tabs to add Inspections and Work Orders

Set more defaults for key information



So many options...

☐ Curb/Ramp

Start/End Curb Ramp

ADA approved ramp

No ramp

Non-ADA Approved

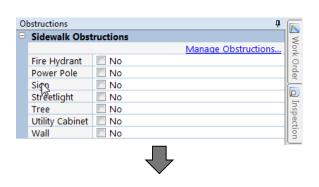
Ramp

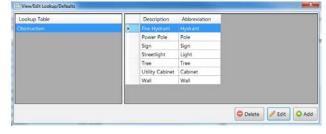
Undefined

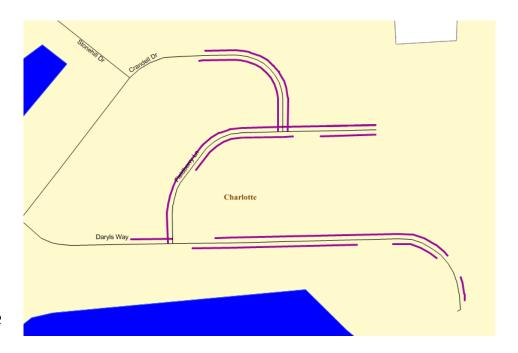
Start/End Ramp ADA Compliance

Compliant
Not applicable
Not Compliant
Undefined

Relation to Street
Curb adjacent
Parkway hardscape
Parkway landscape
Undefined

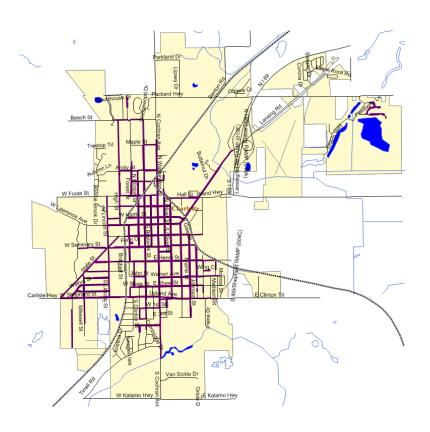






Best Upgrade Ever!

The "final" product



Street: Corrent DISTRICT 1-1 Side: Ear Survey By: JMD	Distress Codes: A. Cracking B. Foulting C. Tree/Root Danage D. Surface Spalling E. Missing Sidewalk F. Ponding	Ramp Types: MDOT 1 MDOT 2 MDOT 3 MDOT 4 NONE 5	North Arrow
Oate: 4/8		,	
	eet: Cocurai	Ranp Type Barrier Free	VES / NO
100 M	4465 9473 9473 9473 7777 7766 7766 7766 7766 7766 7766 7	1117 112 - 4 - 5 - 5 112 - 5 - 5 - 5 113 - 5 - 5 - 5 114 - 5 - 5 115 - 5 - 5 116 - 5 - 5 117	Street:

Why should we keep an inventory?

Auditors want to know how much of an asset you have

Safe Routes to School applications

Track condition of sidewalks for:

Assisting in the budgeting process Work order history Governmental immunity and the 2-inch rule





